

Ngallagunda Layout Plan 2 - Living Area **Amendment 6**

water body

Land Administration

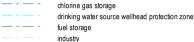


lodged cadastre private lease

recommended settlement zone

settlement zone settlement layout (SL) lot & SL-lot number

Exclusion Boundary (see Aboriginal Settlements Guideline 3)

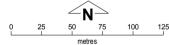


no-go area __ - ___ - ___ power station utility

Land Use (see Aboriginal Settlements Guideline 1)

wastewater

road reserve	road, essential service distribution network
residential	house, residential quarters
visitor camping	camping ground, traditional law and culture
community	child care premises, civic use, corrective institution, educational establishment, health care centre, worship building
open space	agriculture - extensive, essential service distribution network, traditional law and culture
rural	rural pursuit, agriculture - extensive, animal husbandry - intensive, agriculture - intensive, essential service distribution network
recreation	recreation, essential service distribution network
pedestrian access way	essential service distribution network, pedestrian access way
drinking water source protection area	any use permitted under the Drinking Water Source Protection Plan
waterway	agriculture – extensive, agriculture – intensive, traditional law and culture
commercial	art centre, caravan park, motel, office, service station, shop, tourism accommodation
industrial	fuel depot, industry, motor vehicle repair, storage, vehicle wrecking
public utility	electricity supply, essential service distribution network, drinking water supply, wastewater disposal, telecommunications, rubbish disposal



metres projection: MGA zone 52, GDA 94

This Layout Plan does not constitute development approval. It is the responsibility of the developer to ensure that all relevant consents, approvals, licences and clearances are in place prior to commencing physical works on the site. Organisations responsible for such matters may include land owner, local government, incorporated community council, native title representative body, native title prescribed body corporate, Aboriginal Cultural Materials Committee, Environmental Protection Authority, state and federal government departments, and other relevant regulatory authorities. Go to the PlanWA interactive planning map to view Layout Plans with other spatial layers. Base information and aerial imagery supplied by the Western Australian Land Information Authority SLIP 1096-2018-1. Cadastre date 17/01/2020. October 2019 aerial image. Drinking water source protection area derived from the Ngallgunda Drinking Water Source Protection Plan February 2017, commissioned by the Department of Planning, Lands and Heritage.

Settlement layout lots are not derived from calculated dimensions

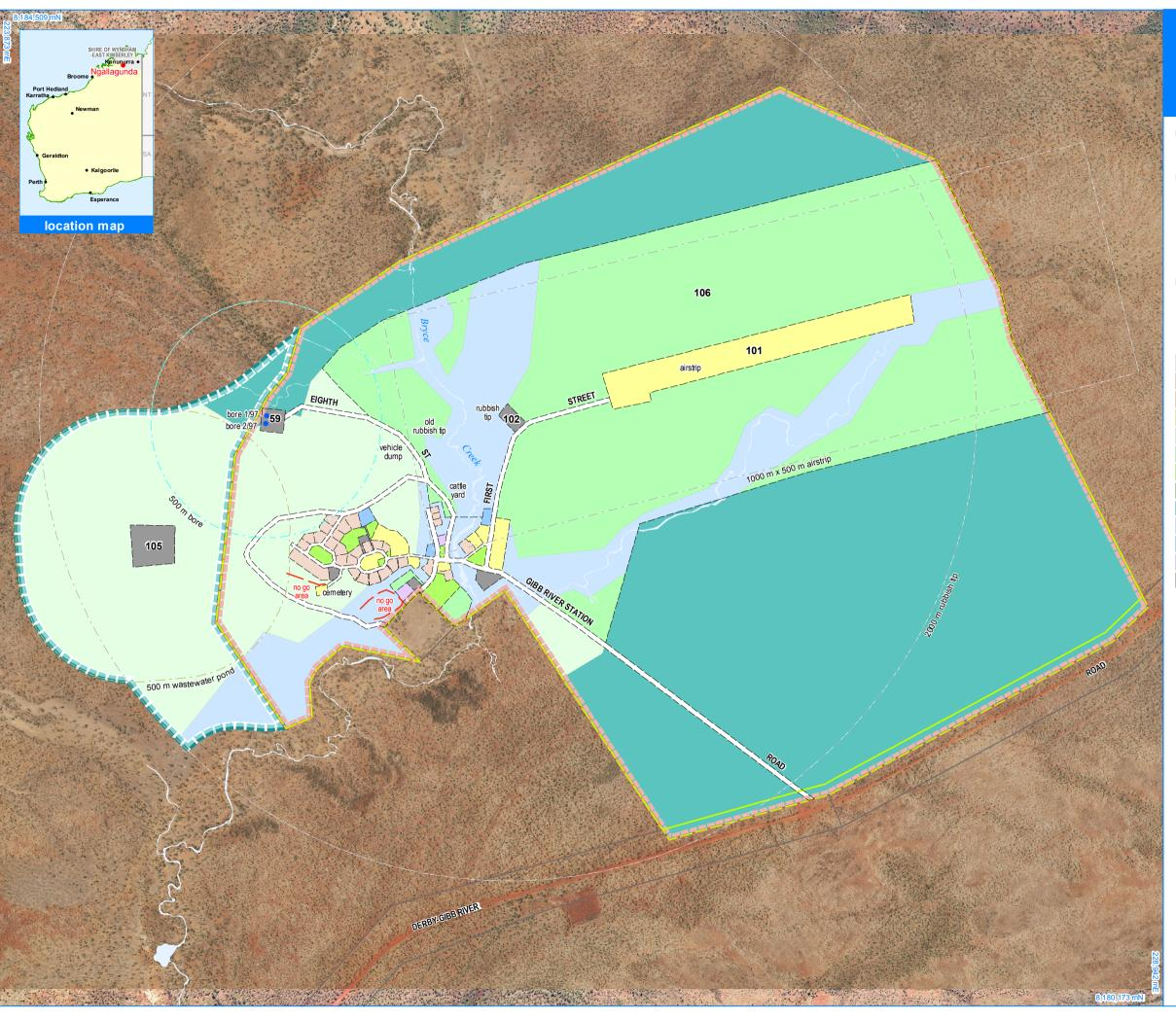
Map document : Ngallagunda LP2 Amd6 - Living Area.mxd Produced by Land Use Planning, Department of Planning, Lands & Heritage on behalf of the Western Australian Planning Commission.

© Western Australian Planning Commission 2020



Ngallagunda Layout Plan 2 Background Report

Layout Plan 2 endorsement			
Community	7 July 2010		
Local Government	17 August 2010		
Traditional Owners	21 August 2013		
WAPC	14 December 2010		
Amendment 6 endorsement			
WAPC	17 January 2020		



Ngallagunda Layout Plan 2 - Context **Amendment 6**

production bore

Land Administration

private lease

lodged cadastre

settlement layout (SL) lot & SL-lot number

Exclusion Boundary

no-go area


drinking water source wellhead protection zone

utility

Land Use

63

road reserve	road, essential service distribution network
residential	house, residential quarters
visitor camping	camping ground, traditional law and culture
community	child care premises, civic use, corrective institution, educational establishment, health care centre, worship building
open space	agriculture - extensive, essential service distribution network, traditional law and culture
rural	rural pursuit, agriculture - extensive, animal husbandry - intensive, agriculture - intensive, essential service distribution network
recreation	recreation, essential service distribution network
pedestrian access way	essential service distribution network, pedestrian access way
drinking water source protection area	any use permitted under the Drinking Water Source Protection Plan
waterway	agriculture – extensive, agriculture – intensive, traditional law and culture
commercial	art centre, caravan park, motel, office, service station, shop, tourism accommodation
industrial	fuel depot, industry, motor vehicle repair, storage, vehicle wrecking
public utility	electricity supply, essential service distribution network, drinking wate supply, wastewater disposal, telecommunications, rubbish disposal



projection: MGA zone 52, GDA 94

This Layout Plan does not constitute development approval. It is the responsibility of the developer to ensure that all relevant consents, approvals, licences and clearances are in place prior to commencing physical works on the site. Organisations responsible for such matters may include land owner, local government, incorporated community council, native title representative body, native title prescribed body corporate, Aboriginal Cultural Materials Committee, Environmental Protection Authority, state and federal government departments, and other relevant regulatory authorities.

Go to the <u>PlanWA interactive planning map</u> to view Layout Plans with other spatial layers.

Base information and aerial imagery supplied by the Western Australian Land Information Authority SLIP 1096-2018-1. April 2009 & October 2019 aerial images. Cadastre date 17.01/2020. Drinking water source protection area derived from the Ngaligunda Drinking Water Source Protection Plan February 2017, commissioned by the Department of Planning, Lands and Heritage.

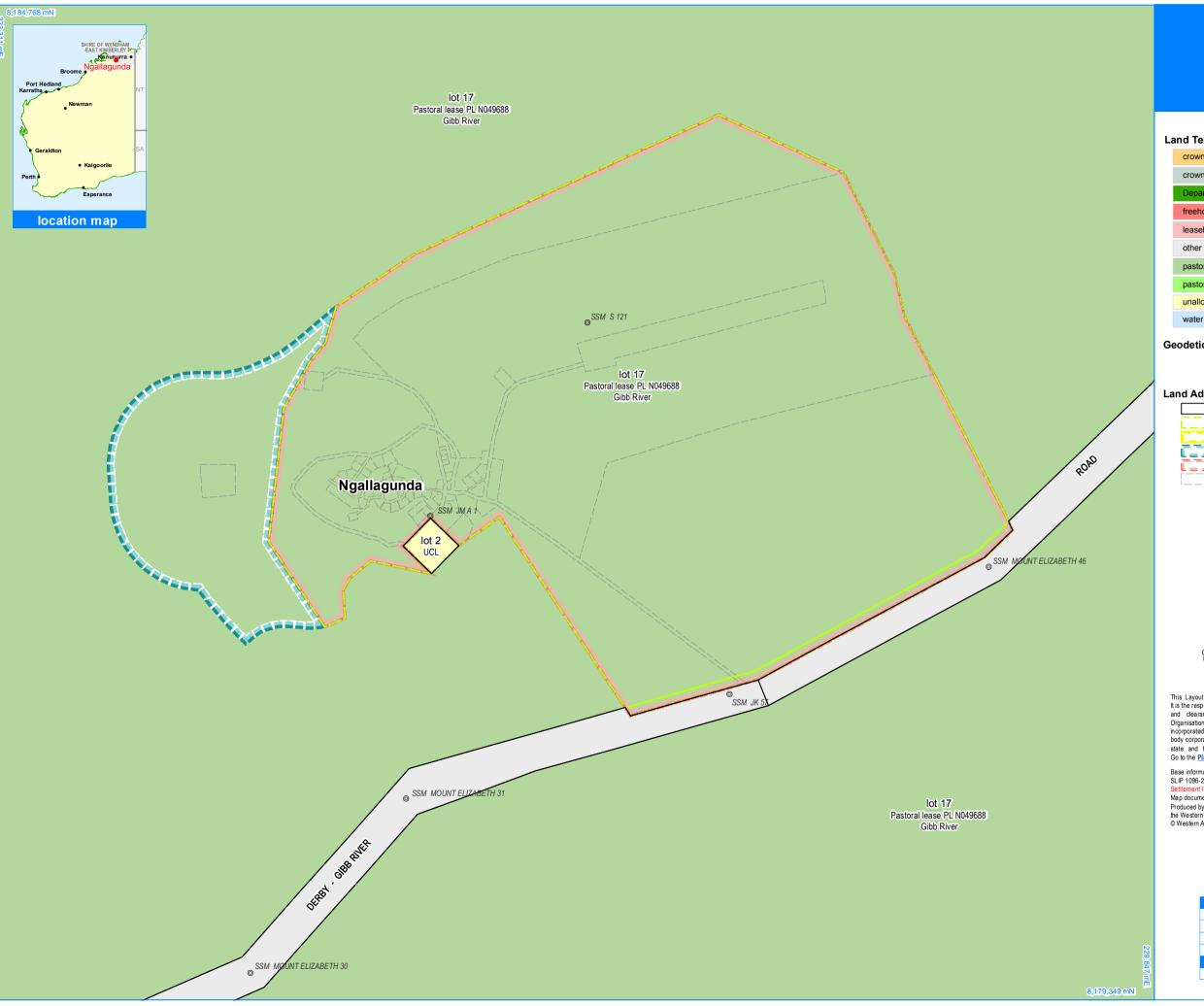
Settlement layout lots are not derived from calculated dimensions.

Map document: Ngaliagunda LP2 Amd6 - Context.mxd
Produced by Land Use Planning, Department of Planning, Lands & Heritage on behalf of the Western Australian Planning Commission.

© Western Australian Planning Commission 2020



Layout Plan 2 endorsement		
7 July 2010		
17 August 2010		
21 August 2013		
14 December 2010		
Amendment 6 endorsement		
17 January 2020		



Ngallagunda Layout Plan 2 - Land Tenure Amendment 6

crown reserve crown reserve - Aboriginal Lands Trust Department of Biodiversity, Conservation & Attractions managed freehold leasehold other pastoral lease pastoral lease - Aboriginal Lands Trust unallocated crown land water reserve

Geodetic Survey Marks

★ bench mark & name⊚ standard survey mark & name

Land Administration



lodged cadastre

recommended settlement zo

settlement zone settlement layout (SL) lot

0 0.25 0,5 0.75

projection: MGA zone 52, GDA 94

This Layout Plan does not constitute development approval. It is the responsibility of the developer to ensure that all relevant consents, approvals, licences and clearances are in place prior to commencing physical works on the site. Organisations responsible for such matters may include land owner, local government, incorporated community council, native title representative body, native title prescribed body corporate, Aboriginal Cultural Materials Committee, Environmental Protection Authority, state and federal government departments, and other relevant regulatory authorities. Go to the PlanWA interactive planning map to view Layout Plans with other spatial layers.

Base information supplied by the Western Australian Land Information Authority SLIP 1096-2018-1. Cadastre date 17/01/2020.

Settlement layout lots are not derived from calculated dimensions.

Map document: Ngallagunda LP2 Amd6 - Land Tenure.mxd

Produced by Land Use Planning, Department of Planning, Lands & Heritage on behalf of the Western Australian Planning Commission.

© Western Australian Planning Commission 2020



Plan 2 endorsement
7 July 2010
17 August 2010

 Community
 7 July 2010

 Local Government
 17 August 2010

 Traditional Owners
 21 August 2013

 WAPC
 14 December 2010

 Amendment 6 endorsement

 WAPC
 17 January 2020